









www.haurakirailtrail.co.nz







Hauraki Rail Trail – The Process

- Announced as one of 7 Quick Starts in August 2009
- HDC Appointed as lead agency
- Feasibility Study
- Awarded \$4M by MED
- 3 Councils contribute between \$500,000 and \$700,000
- Construction
- The Business end of HRT





Hauraki Rail Trail - Feasibility

- Financially feasible as a GRADE 1 cycleway
- Construction of a Grade 1 feasible
- Land access issues
- Legal due diligence
- Ongoing maintenance to be a HRT and NOT ratepayer cost





Hauraki Rail Trail – Grade 1

- 98% of a days ride not to exceed 2%
- Remaining 2% not to exceed 4%
- 2.5 m wide
- 6m curve radius
- Bridges 1.5m

• i.e. Flat!



hauraki railtrail Sherpa & E Bus Hauraki

Hauraki Rail Trail Services

- Sherpa Bus
 Baggage & Bike Movements
 Trail Shuttle
- Secure Car Parking
 Bike Hire
- Accommodation
 Booking Service
 Guided Trips
- Safety & Track Information
- Emergencies & Assistance
- phone: 07 219 3233

mobile: 029 332 6759 www.haurakirailtrail.co.nz

> Hauraki Rail Trail Ltd 407 Mackay Street Thames 3500









Hauraki Rail Trail - Relationships

- Hauraki District Council
- Ministry of Tourism / MED / MBIE
- Matamata-Piako DC
- Thames-Coromandel DC
- Iwi (5 7)
- Department of Conservation
- Waikato Regional Council
- Farmers Fed / Adjacent Landowners
- NZTA





- Three keys to the success of the HRT Project
 - 1. Consultation
 - 2. Consultation
 - 3. Consultation





• Consents

- TCDC limited notifiable Land Use Consent
- MPDC limited notifiable Notice of Requirement for designation change
- HDC Land use and Resource consents
- Waikato Regional Council Bridges & Earthworks
- Building Consents across all 3 districts
 - Bridges
 - Toilets
- Variations to Consents (BC & RC's)





- Historic Places Trust Approvals
 - Rail Corridor Thames to Te Aroha (2 Approvals)
 - Crown Hill Bridge
 - Variations to Approvals and Accepted Archaeologist
 - Toilet at Victoria Battery
 - Waikino to Waihi






- Leases / Easements
 - KiwiRail
 - 1 Lease over Pvt Land and 2 easements
- MOU's
 - TCDC
 - MPDC
 - WRC
 - DoC





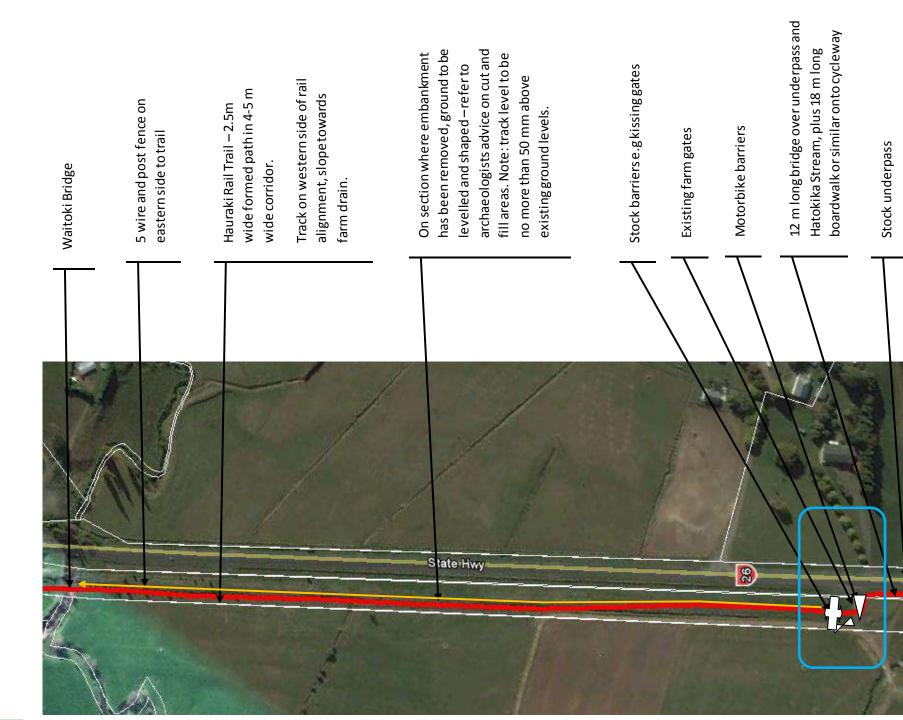
- Concessions
 - DoC
- Licence to Occupy
 - WRC
 - Farmers (LTO from HDC 97 in total)
- Approvals from NZTA for crossings and sections within SH road reserve
- Approvals from Roading Managers for crossings etc on local roads

Iwi Consultation



Shallue_John & Lynda, 5796 SH 26, Waitoki, Te Aroha

Hauraki Rail Trail – proposed cycleway development



Stock barriers e.g kissing gates, providing access into paddock from race

Existing farm gates & crossing

Motorbike barriers

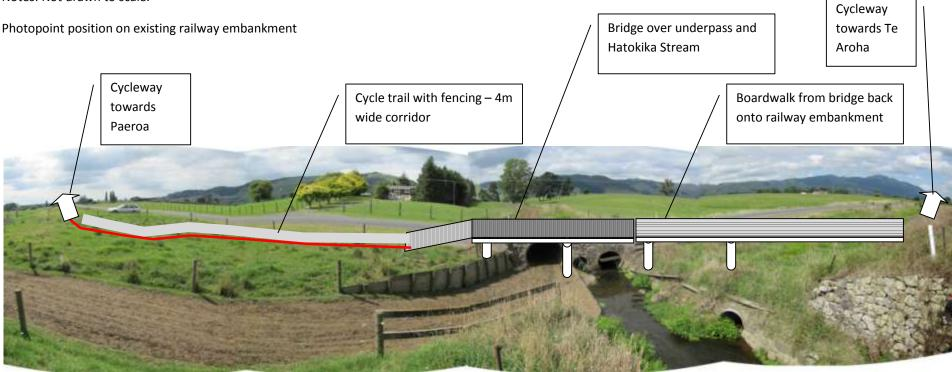
Cycle track follows fence line, 6m radius curves to link from bridge to farm crossing

12 m long bridge over underpass and Hatokika Stream, plus 18 m long boardwalk or similar onto cycleway

Stock underpass

Shallue property – schematic photo montage of cycleway over underpass crossing

Notes: Not drawn to scale.









Hauraki Rail Trail - Construction

- 15 Track Construction Contracts
- 3 Bridge Construction Contracts
 - Pole / Steel Bridges (up to 8m or re-deck existing)
 - Glulam Bridges (single spans up to 25m)
 - Suspension Bridges
- 1 Underpass Contract
- 1 Lighting Contract
- Various Vegetation removal / spraying contracts





Hauraki Rail Trail - Construction

- 6 Fencing Contracts
- Various other structures (bike barriers etc)
- Various Vegetation removal / spraying contracts
- Signs





Hauraki Rail Trail - Construction

- All Contractors were local i.e. Approx \$5M into local business communities
- All contracts completed within time frames
- Construction costs under budget



Hauraki Rail Trail – A Grade 1 Trail

• Construction (excl Waikino to Waihi)

- Track construction
 - 70 km's track
- Bridges
 - 39 bridges
 - Shortest 4 metres
 - Longest 85 metres
 - Total length of all bridges approx 740metres !!!
- Fencing
 - Over 130 km's





- Construction Issues
 - NOT a road!
 - There have been no significant issues since the construction has started
 - Site specific items are addressed with each adjacent landowner prior to undertaking the works
 - Location of the fibre optic cable in Te Aroha section
 - We now own a dead cow...





- Consultation
 - Iwi
 - Farmers
 - Adjacent landowners
 - Communities
 - 3 District Councils

On-going process throughout construction process and then as part of cycleway management.























Hauraki Rail Trail - Before







Hauraki Rail Trail - After












Photo Courtesy of Nigel Campbell
















Hauraki Rail Trail – Bike Barriers







Hauraki Rail Trail – Bike Barriers









Bike Barriers







Hauraki Rail Trail - Governance

- Joint Committee Construction Phase
 - 3 Mayors (TCDC, HDC & MPDC)
 - 3 Iwi Representatives
- Hauraki Rail Trail Charitable Trust
 - 3 Council appointed Trustees
 - 3 Iwi Appointed Trustees





Hauraki Rail Trail - Business

- Day to day managed by a Principal Trail Manager
- Use of trail by public is free
- Businesses using the HRT for commercial purposes pay a 15% commission towards maintenance, management and marketing
- Web-based booking system used to "clip the ticket"
- Branding of HRT / IP





Hauraki Rail Trail – Key Dates

- Karangahake to Waikino upgraded September 2011
- Paeroa to Te Aroha February 2012
- Paeroa to Karangahake March 2012
- Paeroa to Kopu May 2012 (4th at 19h00!!!)
- Official opening 5 May 2012
- Kopu to Thames August 2012






Hauraki Rail Trail – Operational

- Problems
 - Car parking 🙂
 - Dogs 🛞
 - Rabbits...
- Business feedback / Economic benefits
 - Reports of 70% increase in June turnover
 - Businesses increasing kitchen size
 - Employment increases

And we are haven't got to the busy months...




Hauraki Rail Trail – After the Rain













In Memory of Alistair Muirhead

